

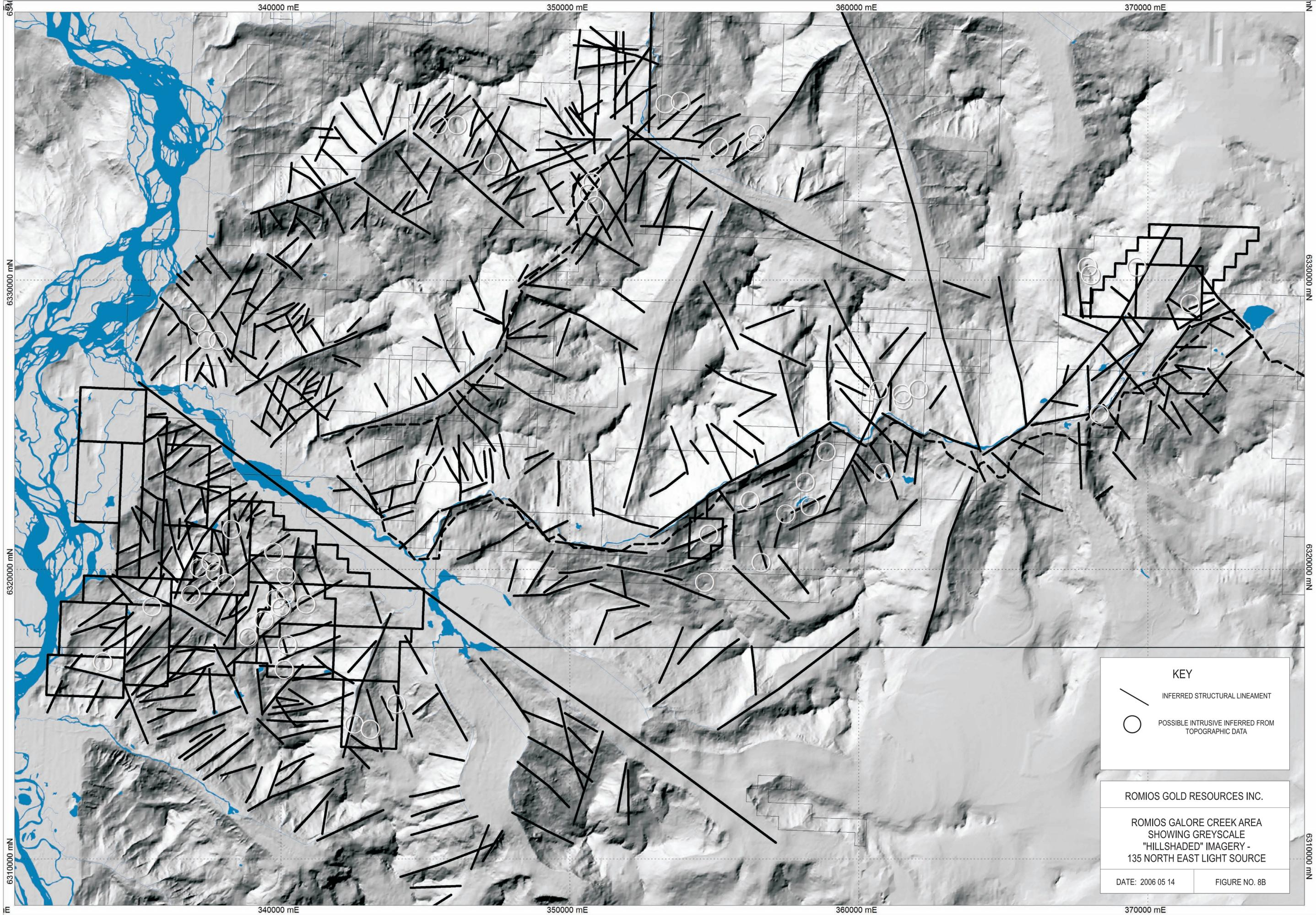
KEY

- INFERRED STRUCTURAL LINEAMENT
- POSSIBLE INTRUSIVE INFERRED FROM TOPOGRAPHIC DATA

ROMIOS GOLD RESOURCES INC.

ROMIOS GALORE CREEK AREA
SHOWING GREYSCALE
"HILLSHADED" IMAGERY -
180 NORTH LIGHT SOURCE

DATE: 2006 05 14 FIGURE NO. 8A



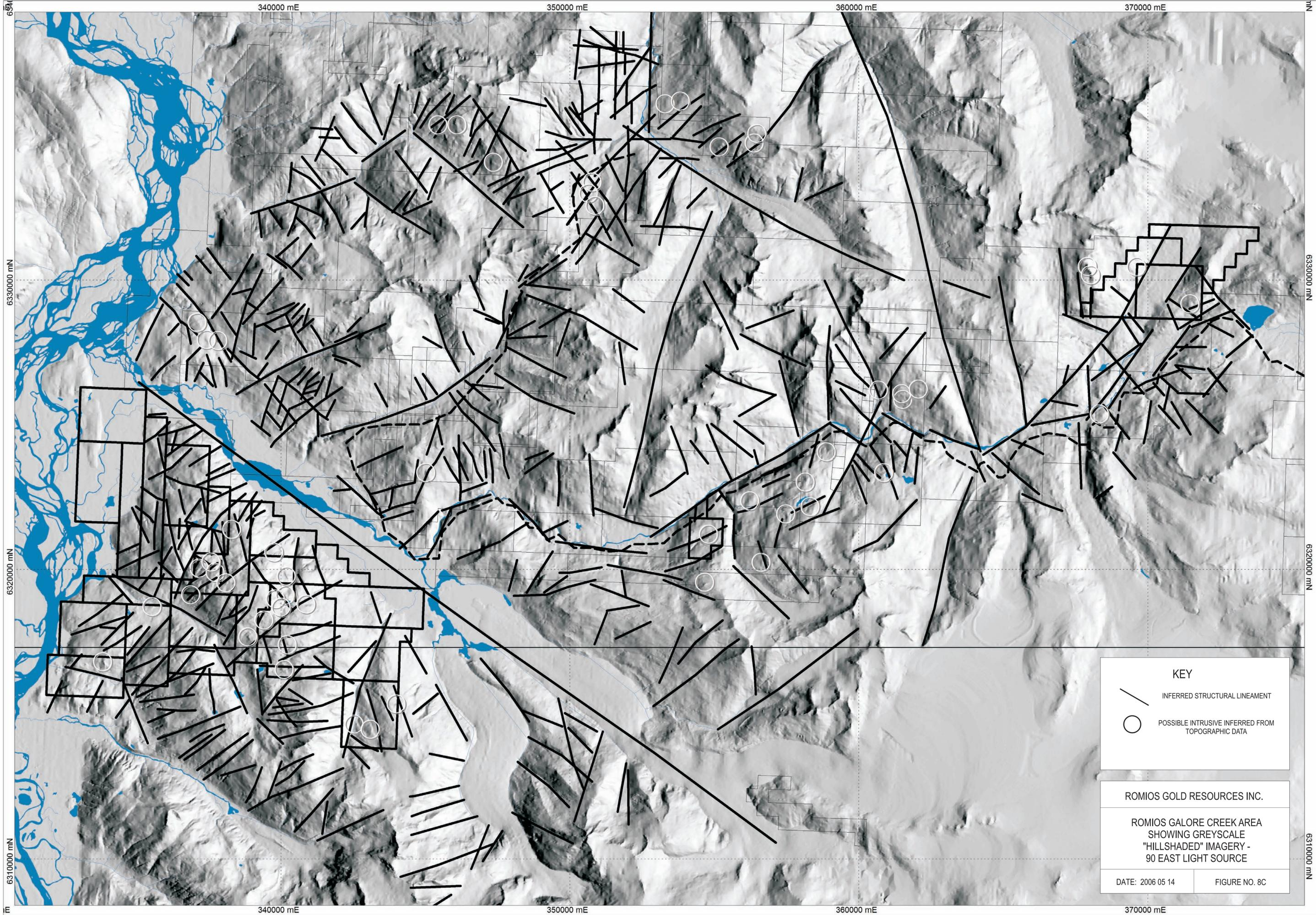
KEY

- INFERRED STRUCTURAL LINEAMENT
- POSSIBLE INTRUSIVE INFERRED FROM TOPOGRAPHIC DATA

ROMIOS GOLD RESOURCES INC.

ROMIOS GALORE CREEK AREA
SHOWING GREYSCALE
"HILLSHADED" IMAGERY -
135 NORTH EAST LIGHT SOURCE

DATE: 2006 05 14 FIGURE NO. 8B



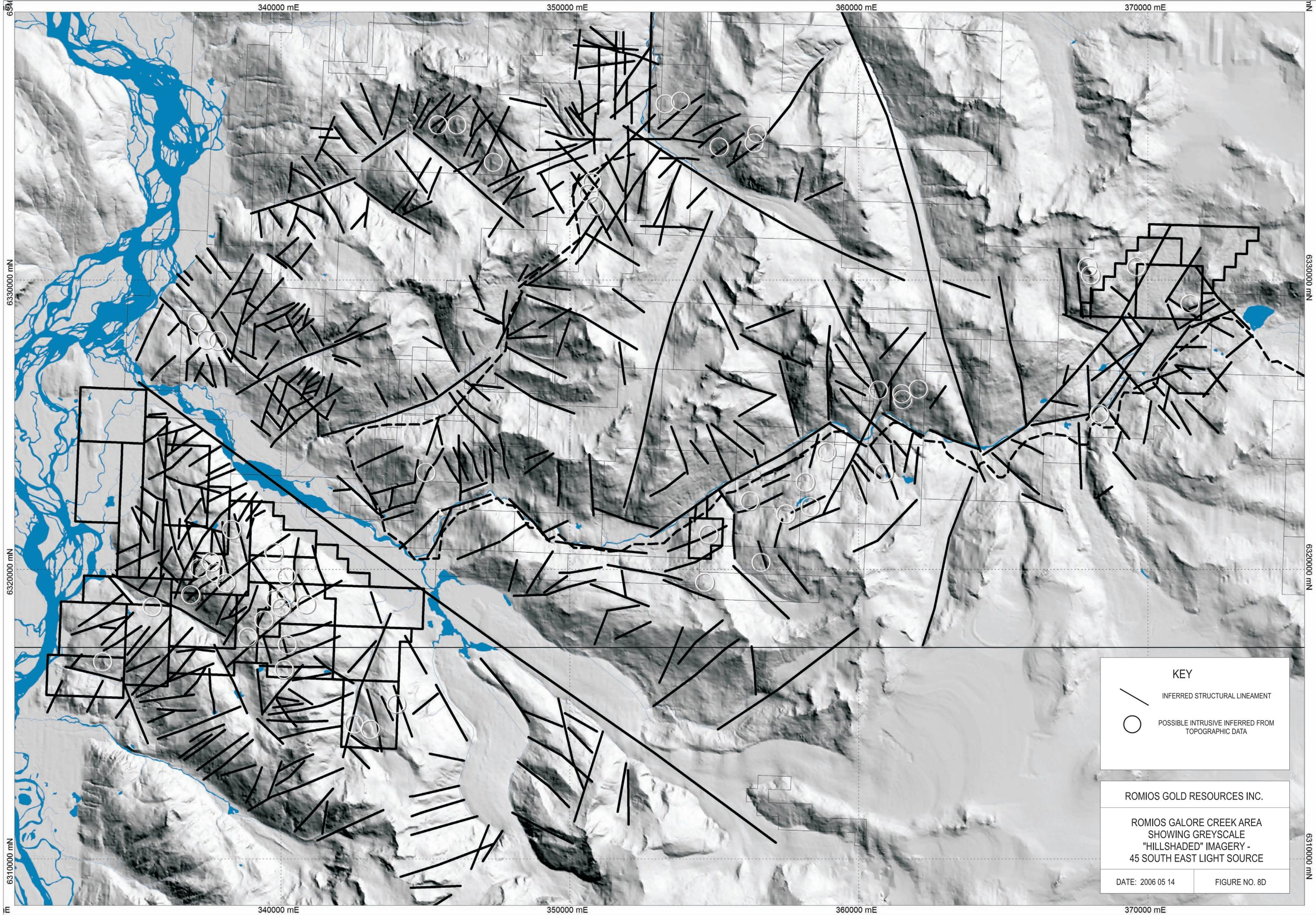
KEY

- INFERRED STRUCTURAL LINEAMENT
- POSSIBLE INTRUSIVE INFERRED FROM TOPOGRAPHIC DATA

ROMIOS GOLD RESOURCES INC.

ROMIOS GALORE CREEK AREA
SHOWING GREYSKALE
"HILLSHADED" IMAGERY -
90 EAST LIGHT SOURCE

DATE: 2006 05 14 FIGURE NO. 8C



KEY

-  INFERRED STRUCTURAL LINEAMENT
-  POSSIBLE INTRUSIVE INFERRED FROM TOPOGRAPHIC DATA

ROMIOS GOLD RESOURCES INC.

ROMIOS GALORE CREEK AREA
SHOWING GREYSCALE
"HILLSHADED" IMAGERY -
45 SOUTH EAST LIGHT SOURCE

DATE: 2006 05 14 FIGURE NO. 8D